

"A Plan of the City of New York from an Actual Survey" The Maerschalck Map, 1755

The Library of Congress



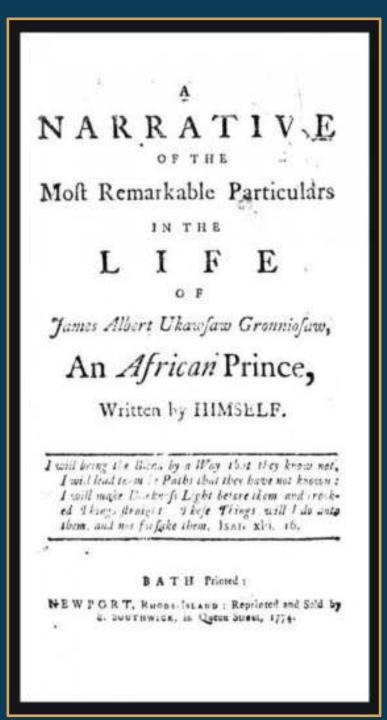
### Gronniosaw Maps:

*Left:* The 1743 Homann Heirs map delineates the 3,400-mile area of the slave trade known at the time as Guinea (in yellow). The savannah region runs in a broad east-west band across West Africa between the Coastal rainforest to the south and the Sahara Desert to the north. *Right:* The borders of West African countries are superimposed on the original 1743 map. Gronniosaw was born in the city of Bournou in northeastern Nigeria.

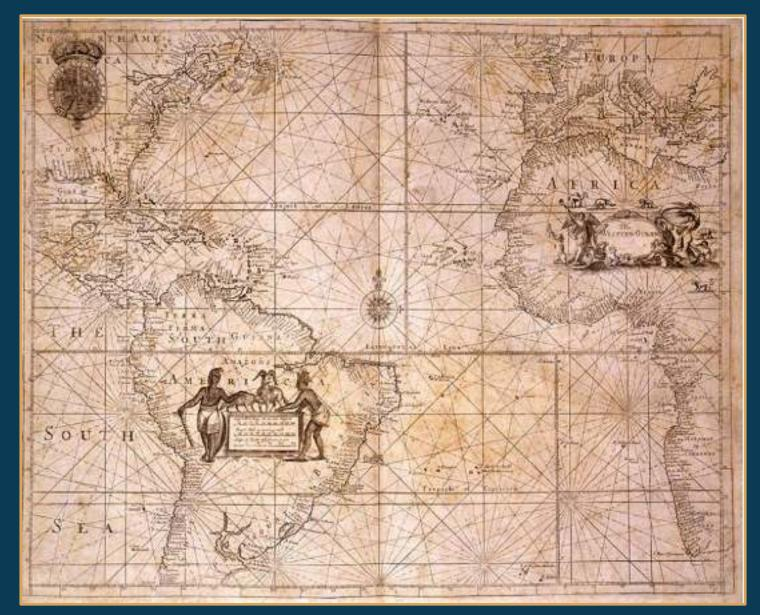
Homann Heirs map courtesy of Geographicus Rare Antique Maps, geographicus.com


The title page of James Albert Ukawsaw Gronniosaw (1774 American edition), *A narrative of the most remarkable particulars in the life of James Albert Ukawsaw Gronniosaw, an African prince / written by himself.* First published in England in 1772.

Beinecke Rare Book and Manuscript Library, Yale University, JWJ Zan G898 770Nb

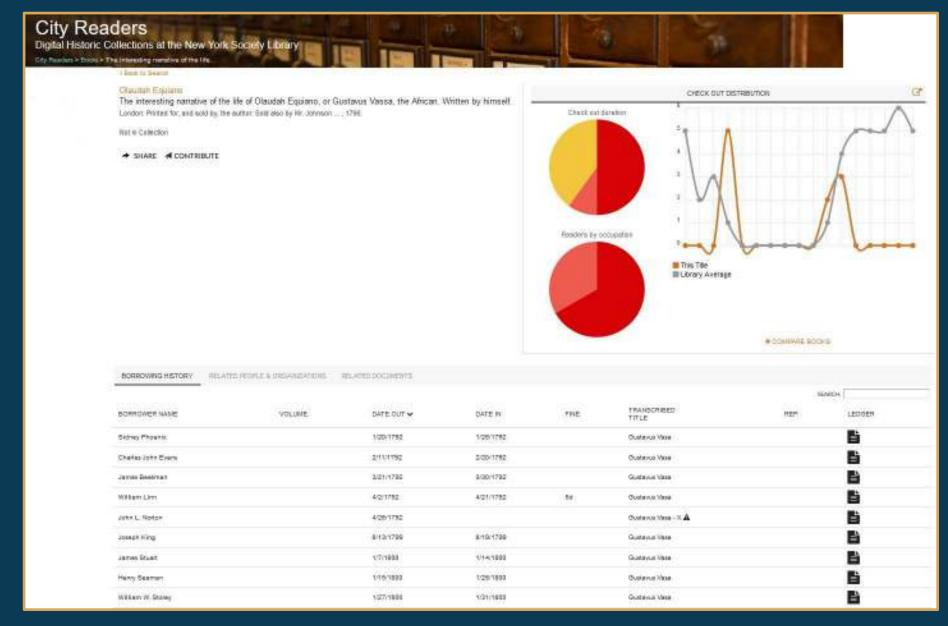


Atlantic Ocean c. 1765 This 18th Century map depicts the Atlantic Basin, the center of the socalled Triangle Trade. Textiles, rum, and manufactured goods from New England or Europe were traded in West Africa for slaves; slaves were carried to the Americas; sugar, tobacco, rum and cotton were transported to New England or to Europe, whose clockwise winds and currents favored the triangular direction of the trade. The New York Public Library





Portrait of Olaudah Equiano facing the title page of the 1794 edition of his popular autobiography, first published in England in 1790 and reprinted a number of times and in different languages. *The Library of Congress* 



The nine members who checked out Equiano's memoir, from the Library's historic charging ledger

The New York Society Library

1 Janus But man Sik 30. 1791-Non Anna Land after an 14 41 Befrantind Ser. ness from how along - nag ( But Styling W 1 1 1 1 1 1 San Middan Maria RA. and That we 4. 4 Portion Sthere In fam when you 王弟 the later of the second R. hand and the second and in a the prost tree 北方のか The starting 100 1 tillis Here shall - 20 BLACK 540 2 Part - Kan Hilm 18 and . Protesting Station of =4 = 2" all the the 3 - 5 Barry Maryle -201 - Weillest Vindel the Hailer In & horge Litter Sec. 20 - 2 Minutes marking Really de Autothe Frankels 1.8 12 12 - Frances Line -- 1 Robin Mad Sint - 13 18 mar I. A new low and the fit 19 Homin Shepak Ser 32 4. 10 1 + Million Manny april X'Lat 6 7.00 . 12 Stort Andrawal . is I a to Fortune Marlinger 39 26 Sugard & Sugar Sum and a charter willing To - attainer Branser 2014 Haven Chart to = I Sudan from Pr Harry Editoria . - I Minima 3/4.4 and Si. th 1 Burner Barrel 1 20 - 18 Marin 22 Roma Mannie Al - 2 States freechildred 10 10 - T. Mingh \_ P Pour B - Samer derra Brite - 17 14 - 6 - 125 256 16 \_ Some as there = == 7- +- 7\* 24 215 Justinging Manny -1.00 19 and the state of the 20 1 alto limme 44 4.0 ~

James Beekman's ledger page, showing the circulation of Equiano's memoir

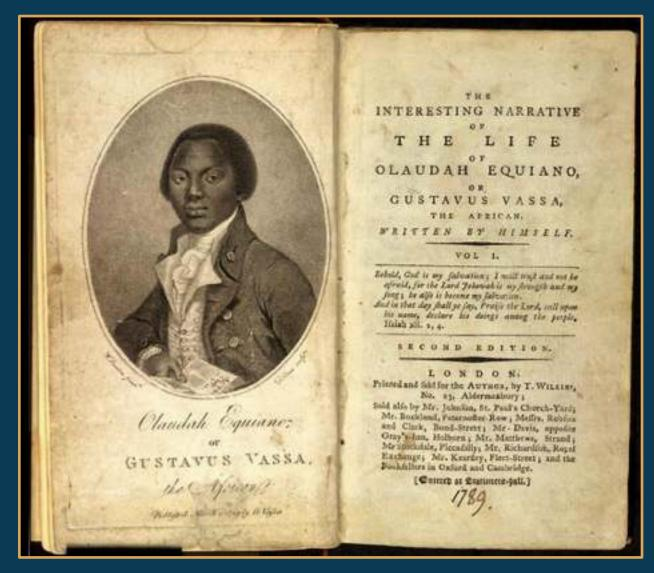
The New York Society Library



### Equiano Maps:


Left: The 1743 Homann Heirs map delineates the 3,400-mile area of the slave trade known at the time as Guinea (in yellow). The savannah region runs in a broad east-west band across West Africa between the Coastal rainforest to the south and the Sahara Desert to the north. *Right:* The borders of West African countries are superimposed on the original 1743 map. Olaudah Equiano came from Eboe (Igbo or Ibo peoples) in today's eastern Nigeria.

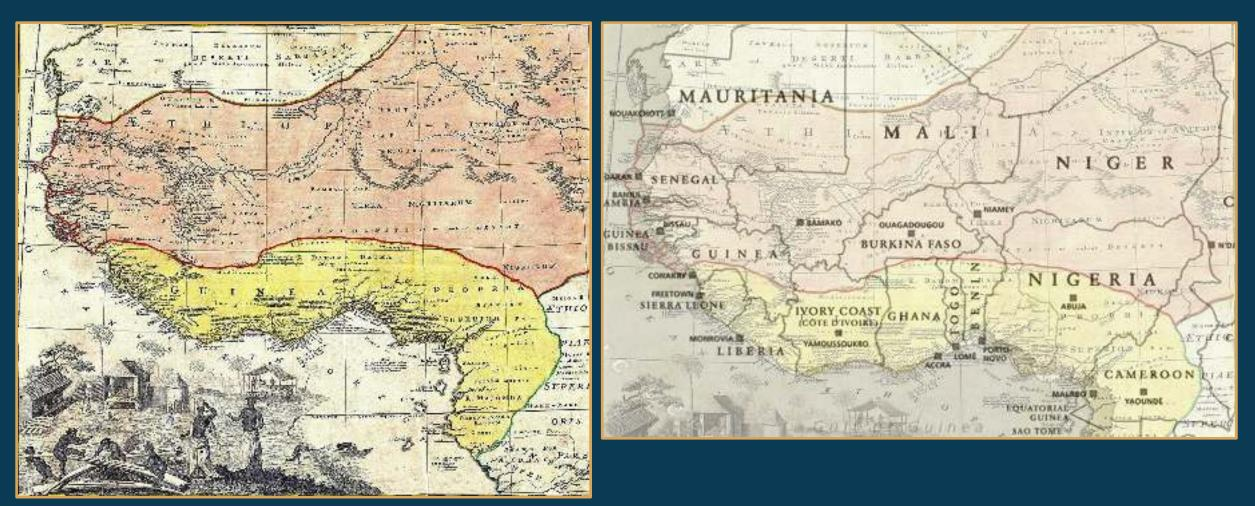
Homann Heirs map courtesy of Geographicus Rare Antique Maps, geographicus.com



The interesting narrative of the life of O. Equiano, or G. Vassa, the African ... written by himself (London, 1789) The British Library This famous diagram of the slave ship *Brookes*, in an age before photographs, was one of the first widely reproduced political posters and one of the abolitionists' most powerful tools.

from Thomas Clarkson's 1808 History of the Abolition of the African Slave Trade





# Venture Smith Maps:

Left: The 1743 Homann Heirs map delineates the 3,400-mile area of the slave trade known at the time as Guinea (in yellow). The savannah region runs in a broad east-west band across West Africa between the Coastal rainforest to the south and the Sahara Desert to the north. *Right:* The borders of West African countries are superimposed on the original 1743 map. Venture Smith, whose African name was Broteer, was born in Dukandarra—probably north of the present-day country of Ghana.

Homann Heirs map courtesy of Geographicus Rare Antique Maps, geographicus.com


Venture Smith's first real-estate purchase in 1775 in East Haddam, Connecticut.

connecticuthistory.org

To all People to whom thefe Prefents thall Come, Ocettine K NOW YE, That J. Ale Burgham of Saft Studdens Received to my full Satafaction, of Venture a for negro Report in Studence in the County she Do Give, Grant, Bargain, Sell and Confirm unto the faid Postere & his har & altern forcer One Cotain Sound of land Lying in I Walter Brancher as follows here & Bogning at a the Strene a hack in the Monthe Confer Contrast Chapter and have there at the ly high Comment and should be the attack by Jung in Chapt for Scheme Lord there is mathered you have Jung in Chapt for Scheme Lord there is a thirty southers and Bringhour Land to Brande atte theme Sufferly southers to the fifting (no theme by it can to the fift markened towns, in the fifting (no theme by it can of Sand . and Vinter to have they to a tout for theme to Part & Report & to cart the Plington Sand in the cart that to the water & all likely to Cours up to and on the Backs the light to Prington Sange It Base and to Bolothe above Granted and Bargained Premilles, with the Appartmenter storest, uns Access the field Weithow & Access to An Access Stores and Allagen for ever, to An and the route projet We and Brand. And Alle, " the full Storege Stores S my Hon, faxaves and Administrators, Commer with the field 20. The set auf deell die Hernalung of werk Preferen, of an an weit triand of the Prevailing as a gross models it to Britagin, Fenklingin passi have good it give en Berguin and Sell the free in Marrier and Poers as it ators Willer, and the de fance a fait of all formationers what is ent. The fait face of the orthogonal ators and an an and the fait of the orthogonal ators and any data which the fait of the orthogonal ators and any ful to may and h. ersy Branche even in WARRANT and defined the share providents toget and freedom and the share providents and the field with the first state and the first state Christopha what furthers .... In WITTER WRANDS hart derenne ite -ry Hard and Seal its P Day & March Table 180000 Yur dithe Reign of Our Savernigh Lond O E, O B G B de Tairl, of General dervan, her. KING derr Donal, 13 20 Abel Brog form S alsol Sunday have and second Another County for Salt Standing and Santa Standing ton Propagato State of the Sound State of Standing to Salt Sugar Standing to State of the forget of Standing State State of the Sound State of State of the Sound State of Recented april there 25 Same of daylow tall

Title page of Venture Smith's autobiography, published in New London, Connecticut, in 1798.

> Documenting the American South, docsouth.unc.edu





Venture Smith's headstone. Smith, who died in 1805, is buried beside his wife, Meg, in the graveyard of East Haddam's First Congregational Church.

The inscription reads

"Venture Smith, an African, tho the Son of a King he was kidnapped & sold as a slave but by his industry he acquired Money to purchase his Freedom."

Courtesy of photographer David C. Nelson

## On being brought from AFRICA to AMERICA.

A PORT ALL COLOR TELESCONS

### 37

L WAS mercy brought me from my Pagan land, Taught my benighted soul to understand That there's a God, that there's a Saviour too : Once I redemption neither sought nor knew. Some view our sable race with scornful eye, 5 "Their colour is a diabolic die." Remember, Christians, Negroes, black as Cain, May be refin'd, and join th' angelic train.

Poem by Phillis Wheatley, published in her 1773 book Poems on Various Subjects, Religious and Moral Frontispiece portrait of Phillis Wheatley, author of *Poems on Various Subjects Religious and Moral.* 


The portrait is attributed by some scholars to Scipio Moorhead (active *c*. 1773), an enslaved African American artist based in Boston, who is mentioned in the dedication of one of Wheatley's poems.

The frame reads "Phillis Wheatley, Negro Servant to Mr. John Wheatley of Boston."

National Portrait Gallery, Smithsonian Institute



This book of verse centered around Phillis Wheatley was just nominated for a National Book Award.



Frontispiece portrait of Phillis Wheatley, author of *Poems on Various Subjects Religious and Moral.* 

The portrait is attributed by some scholars to Scipio Moorhead (active *c*. 1773), an enslaved African American artist based in Boston, who is mentioned in the dedication of one of Wheatley's poems.

The frame reads "Phillis Wheatley, Negro Servant to Mr. John Wheatley of Boston."

National Portrait Gallery, Smithsonian Institute



Joseph Lloyd Manor on Long Island, where Jupiter Hammon lived and wrote

Courtesy of Preservation Long Island



Hammon's Address, published in New York and Philadelphia in 1787

# ADDRESS

# NEGROES

IN THE

### STATE OF NEW-YORK.

BY JUPITER HAMMON,

Servant of JOHN LLOYD, Jun. Esq. of the Manur of Queen's Village, Long-Island.

" Of a truth I perceive that God is no respecter of " persons:

" But in every Nation, he that feareth him and work-" eth righteousness, is accepted with him."---

Acts X. 34, 35.

NEW-YORK : Published by SAMUEL WOOD, No. 362 Pearl-street, 1806.

(C) - (C)

## Jupiter Hammon's 1789 "An Essay on Slavery"

Hillhouse Family Papers in Manuscripts and Archives, Yale University Library

on daving a an Edrey the come as venues white this The know those had the new? Come blight Sofre wake as free that bring us to our fest 10. Attingle means in Harry the will fromy unto our good He hall meny had beyout the Sky white in his boly server. former unto me ye humble touls Although you two in ship I heap alive, and saves the overl. Alt give excende dife: to all that to repeat of sin Be they then bond or free I am their favour and there herry They must come conto me thear the words prove of this good the call is lout and costain The must be judged by his word Without respect of person . Come lit as such his precepts non With humble would one ill sundy how and much the great reward. Although we same from Africa The look unto our list To half our hearts to agh and heary Although we are on davery Bound by the yoke of Man? The must always have a single bys And do the best we can? Come let us join with humble voice How on the Schristian spore I we will have our only choice. The flavery no more